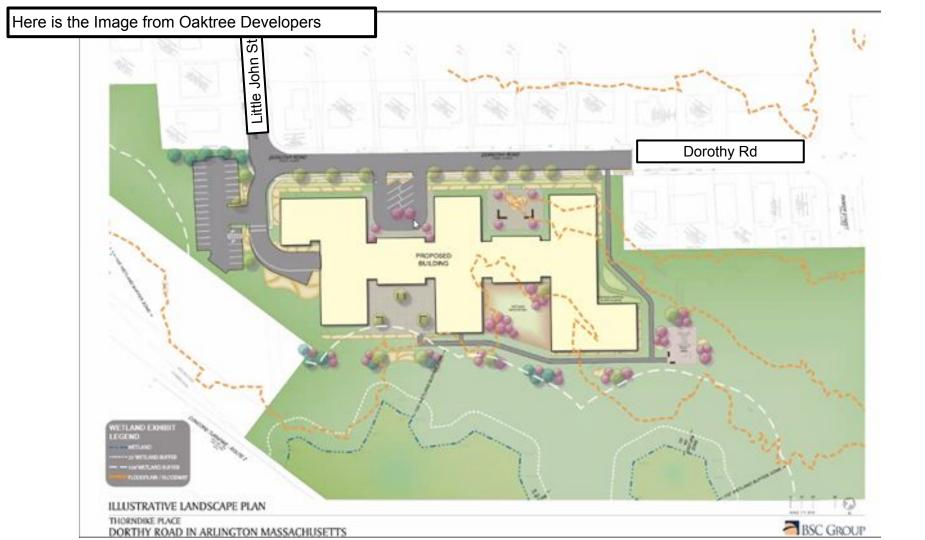
Understanding the Size and Scope of the Mugar Wetlands Project

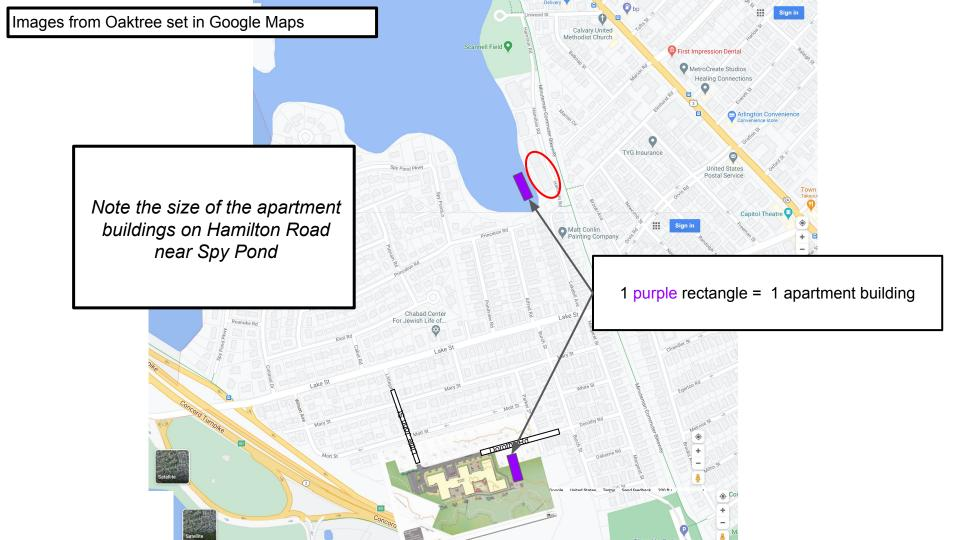
Background

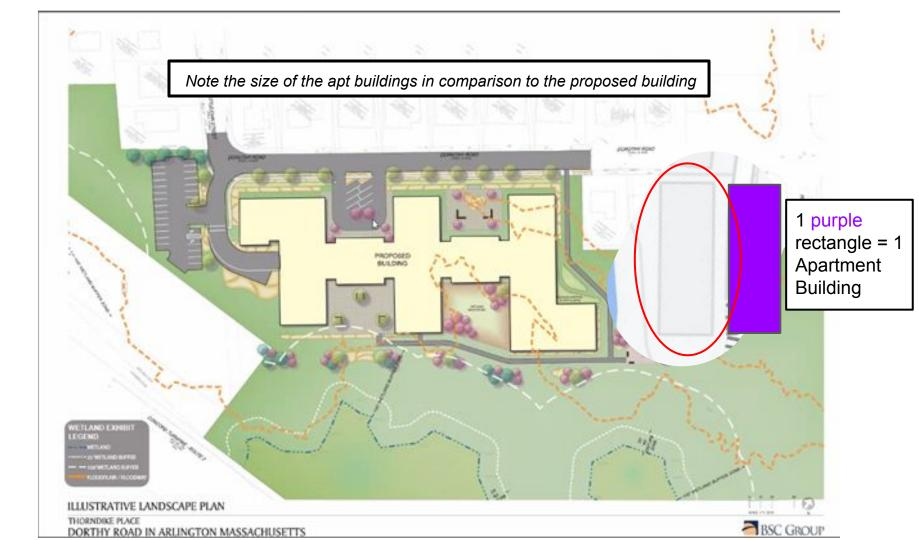
I struggled to understand the size and scope of Oaktree's proposed development within the context of our neighborhood.

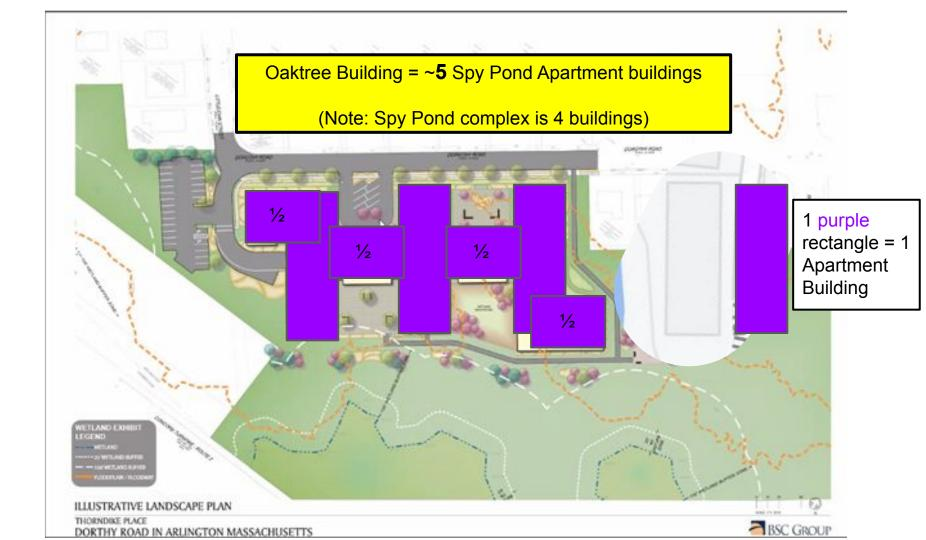
So, in order to better understand, I compared images shared from the Oaktree developers with Google Maps.

Here's what I learned...

























Say NO to the Mugar Development

With further context and understanding, it is clear that this proposed development **is not** in the scope, style, and spirit of our neighborhood.

Thank you for your support,

Erin Freeburger 20 Parker Street